

BEYOND FLOODS MONITORING

Alexia Tsouni
Haris Kontoes
Emmanouela Ieronymidi
Themistocles Herekakis

Institute for Astronomy & Astrophysics, Space Applications and Remote Sensing
National Observatory of Athens
Greece





Flood events are the world's most frequent natural disasters affecting a large number of people and assets.



Factors affecting floods

- * Rainfall intensity and duration;
- * Characteristics of the river and the basin (area, shape, slope, soil type and land use), antecedent conditions, extreme temperature;
- * Drainage systems and river (or generally water resources) management;
- * Human activities, such as agriculture, urban development, industry and tourism, but also climate change, contribute to an increase in the likelihood and adverse impacts of flood events.



European Union Floods Directive 2007/60/EC


The EU Floods Directive "on the assessment and management of flood risks" aims to reduce and manage the risks that floods pose to human health, the environment, cultural heritage, economic activity and infrastructure.

This Directive applies to inland waters as well as all coastal waters across the whole territory of the EU, and defines flood as 'a covering by water of land not normally covered by water'.

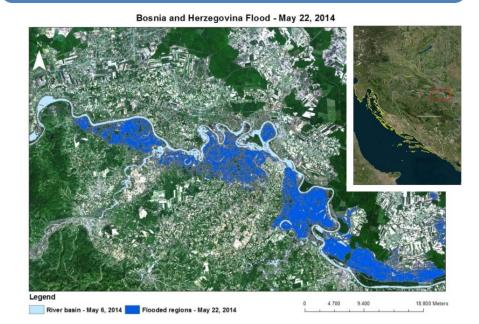
Member States are ultimately required to establish flood risk management plans focused on prevention, protection and preparedness.



BEYOND's Floods Observatory for Greece & South-Eastern Europe



We register major flood events and we publish the flood mapping results produced following the processing and photo-interpretation of satellite Optical and SAR images.



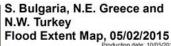
The final BEYOND Workshop, 17 May 2016 Athens, Electra Palace



BEYOND's **Floods Observatory** for Greece & **South-Eastern** Europe Case study: Floods in Greece, Bulgaria, Turkey, Evros river, 05/02/2015



Floods Observatory





Pre-flood extent: 29/01/2015

The map has been produced by the BEYOND Centre of Excellence. The purpose of the current product is to map the flood extent of the flood even

Data Sources

Processed Imagery: Sentinel 1 SAR images acquired on 29/01/2015 and 10/02/2015. Vector layer: Administrative boundaries from GADM (Global

in area surrounding the borders of Bulgaria, Greece and Turkey on 10/02/2015. The pre-flood and post-flood Sentinel 1 SAR GRDH images have been used for vater and LU/LC masks, 5.K-means clustering, 6.Photointerpretation

The product is available through the BEYOND website at the following URL

The map, elaborated in the framework of the BEYOND project, is realised to the best of our ability. All geographic information has limitations due to scale resolution and date of original data sources.







BEYOND's Floods Observatory for Greece & **South-Eastern** Europe

Case study: Floods in Greece 16/01/2016



Floods Observatory

Rodopi Area - Greece Flood Extent Map, 16/01/2016



Administrative Boundaries Pre-flood extent: 12/01/2016

Post-flood extent: 18/01/2016

The map has been produced by the BEYOND Centre of Excellence. The purpose of the current product is to map the flood extent of the flood event

Inset map based on:High resolution LSO/VLSO Orthophotos of Ktimatologio S.A. Processed Imagery: Sentinel 1 SAR images acquired on 12/01/2016 and 18/01/2016 Vector layer: Administrative boundaries from GADM (Global

n the area of Rodopi on 16/01/2016. The pre-flood and post-flood Sentinel 1 SAR GRDH images have been used for the production of the current map. mage processing was done using ESA SNAPv3.0 toolbox. The steps followed vere: 1. Radiometric calibration: 2. Speckle noise filtering: 3. Terrain correction

The product is available through the BEYOND website at the following URL:

Framework

The map, elaborated in the framework of the BEYOND project, is realised to the best of our ability. All geographic information has limitations due to scale resolution and date of original data sources.

Contact

BEYOND funded under: FP7-REGPOT-2012-2013-1

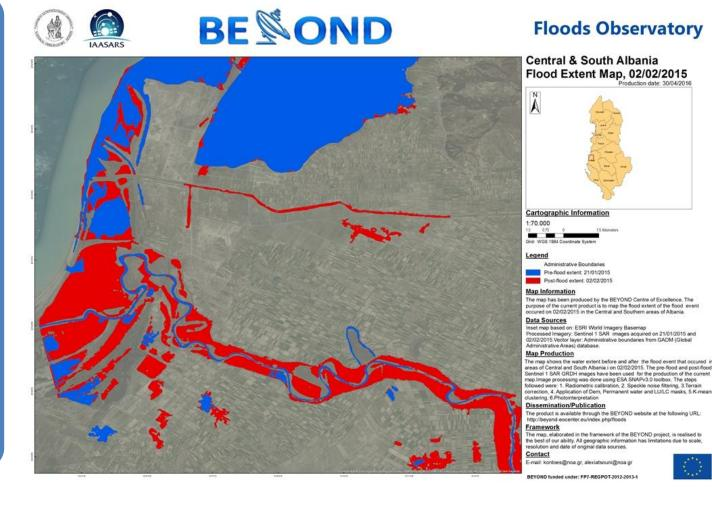






BEYOND's
Floods
Observatory
for Greece &
South-Eastern
Europe

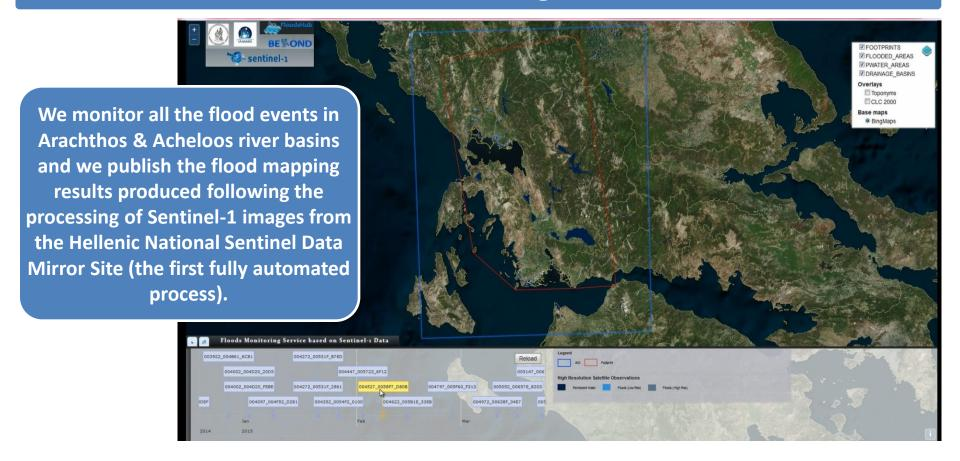
Case study:
Floods in
Albania
02/02/2015







Overview



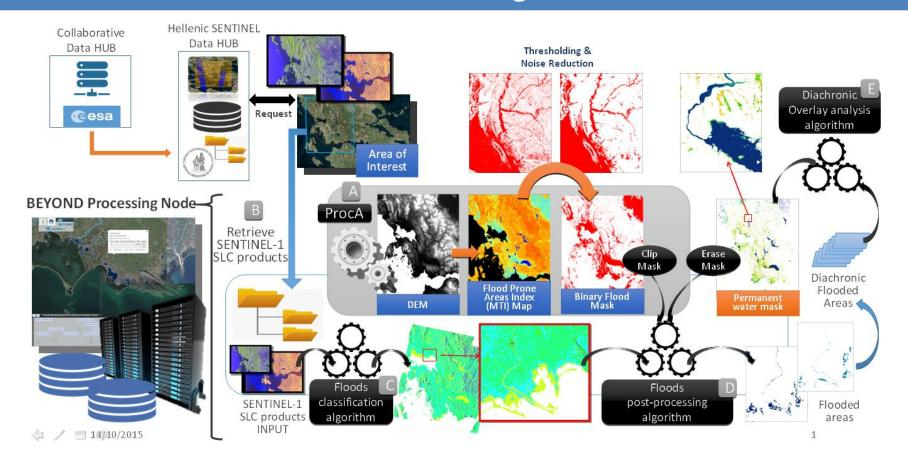


Detail





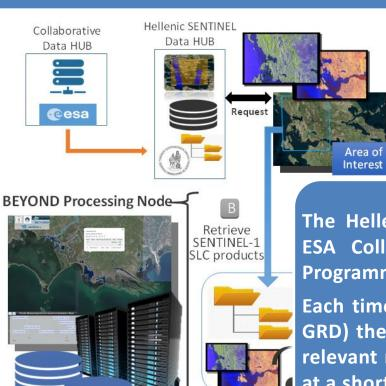
Architecture







Architecture



SLC products

DATA RETRIEVAL

The Hellenic SENTINEL Data HUB continuously monitors the ESA Collaborative Data HUB via a dedicated Application Programming Interface (API).

Each time a SENTINEL acquisition is available (Level-1, SLC or GRD) the Hellenic SENTINEL Data HUB extracts and stores the relevant metadata as well as the original acquisition data first at a short-term and finally at a local (NOA premises) long-term storage archive (100 TB volume).

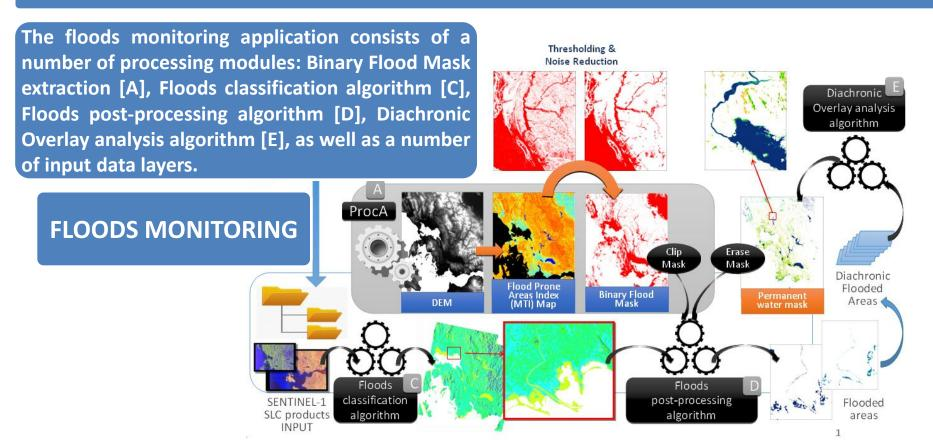
The final BEYOND Workshop, 17 May 2016 Athens, Electra Palace

14/10/2015



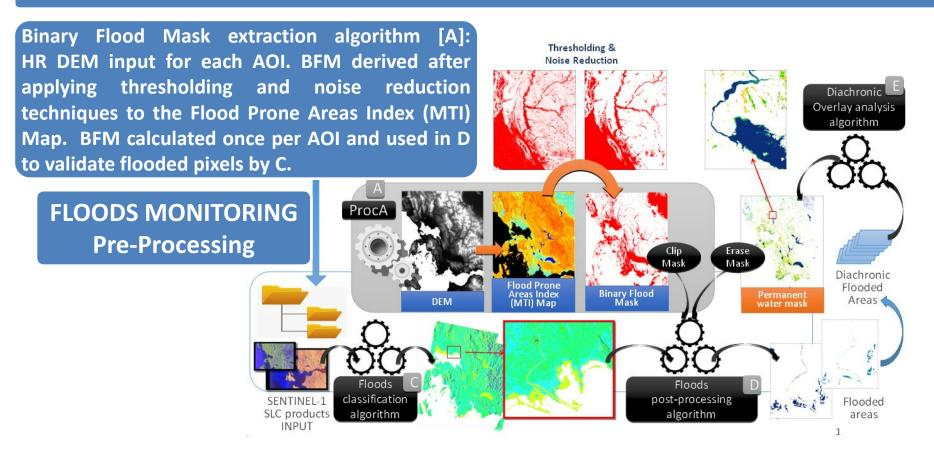


Architecture



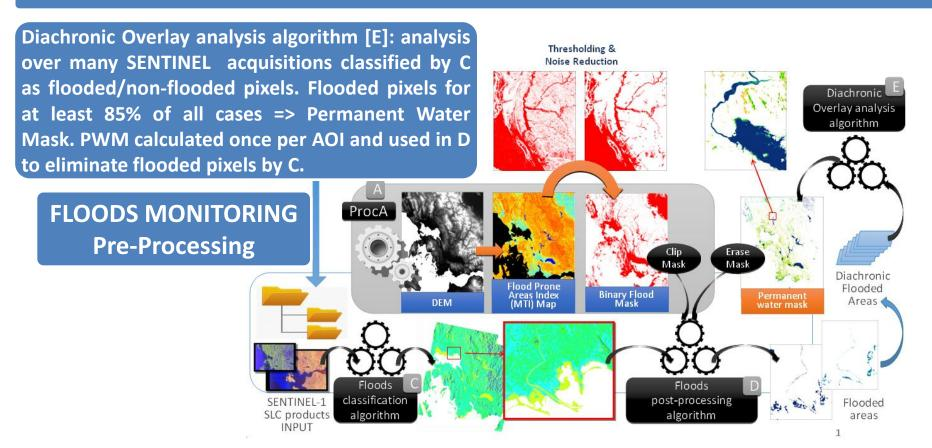


Architecture



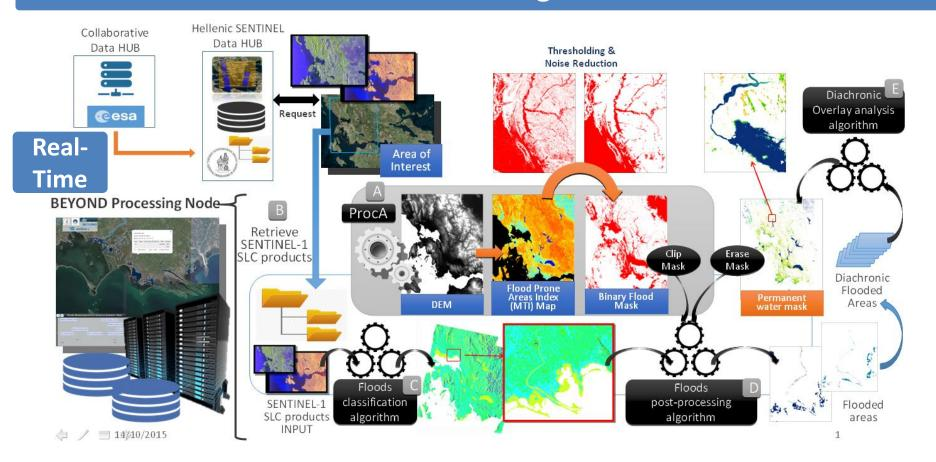


Architecture





Architecture







VIDEO

VIDEO



MoU with the Public Power Corporation S.A. Hellas (PPC S.A.)

We have established cooperation with the Public Power Corporation S.A. Hellas (PPC S.A.), as there is a mutual interest in the field of studying floods and developing a methodology for monitoring and management of flood risks.



The contribution of PPC S.A. covers the provision of relevant expertise and information derived from the processing of the in-situ collected data of the hydrometeorological network operated by PPC S.A., and data relating to the management of the hydrological basins under study.



CASE STUDY:

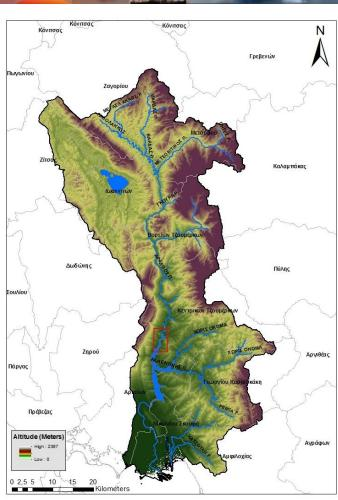
The first case study is the river basin of Arachthos (2.209 km²), a river with several flood events, just upstream of the city of Arta, where PPC S.A. is operating two hydroelectric plants:

1) a large one known as Pournari I (effective capacity of reservoir 303 million m³)

2) a smaller one known as Pournari II (effective capacity of reservoir 4 million m³).







The final BEYOND Workshop, 17 May 2016 Athens, Electra Palace



BEYOND Twinning with CIMA Research Foundation, Italy

1st training: 9-13 February 2015

2nd training: 11-15 April 2016





www.cimafoundation.org





BEYOND Twinning with CIMA Research Foundation, Italy

CIMA has developed the **DEWETRA platform**, a real-time integrated system for hydro-meteorological and wildfire risk forecasting, monitoring and prevention which is fully operational at the Italian Prime Minister Office – National Department for Civil Protection – "Centro Funzionale Centrale".

In the field of floods CIMA has developed the **Flood-PROOFS** (Flood-PRObabilistic Operational Forecasting System), a system which is operative in real time since 2008, designed to assist decision makers during the operational phases of flood forecasting, nowcasting, mitigation and monitoring in small and medium catchments (areas of the order of some 103 km²), typical of Mediterranean environment.

Flood-PROOFS includes the **Continuum model**, a continuous distributed hydrological model that strongly relies on a morphological approach, based on a novel way for the drainage network components identification.



Continuum distributed hydrological model

O

OBSERVE TO PREDICT.

PREDICT TO PREVENT.

A complete and distributed model that allows to simulate the main hydrological processes.

Designed with simple but robust processes schematization and with the possibility to exploit remote sensing data. It can be implemented also in scarce data environments

•Simple but complete description of Hydrological Cycle

•Fully Distributed

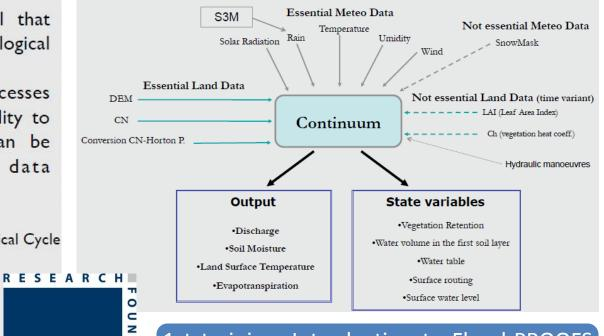
•Complete Mass Balance

•Energy Balance

·Based on simple terrain data

·Possibility of using satellite data

Aptitude to data assimilation



1st training: Introduction to Flood-PROOFS system, focusing on the Continuum hydrological model, including theoretical background & Orba case study in NW Italy.





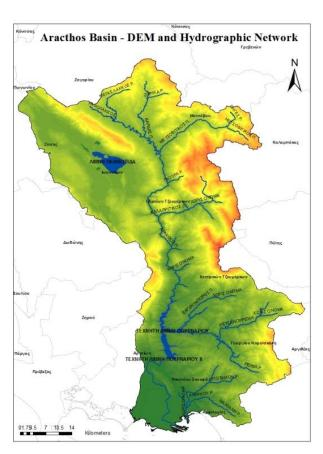
Continuum distributed hydrological model

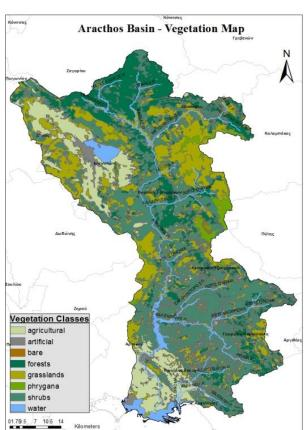
2nd training: Set up of the Continuum model for Arachthos river case study in West Greece:

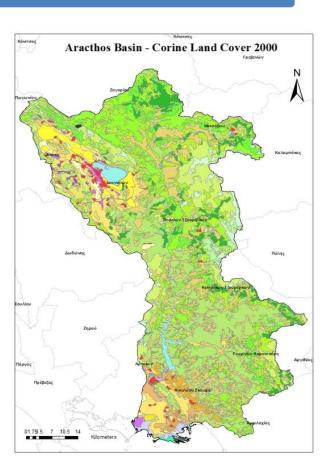
- Preparation of the input static data;
- Adaptation of scripts and generation of the static data for the model;
- Preparation of a sample of meteorological timeseries for the model;
- Interpolation of the meteorological variables;
- Preparation of the configuration file and the calibration of the model.



Continuum distributed hydrological model - Arachthos river basin







The final BEYOND Workshop, 17 May 2016 Athens, Electra Palace





Continuum distributed hydrological model - Arachthos river basin

Collection of all the available meteorological and hydrometric timeseries of the last 5 years for the running of the model in Arachthos river basin.

Stations:

- PPC S.A.
- HNMS
- NOA





